Irene Kurata, Chair John Ballard, Vice-Chair John Carmody, Commissioner Mike Cozzolino, Commissioner Jessiqa Pace, Commissioner



LOMITA CITY HALL COMMISSION CONFERENCE ROOM

24300 Narbonne Avenue Lomita, CA 90717 Phone: (310) 325-7110 Fax: (310) 325-4024

AGENDA REGULAR MEETING PUBLIC SAFETY AND TRAFFIC COMMISSION WEDNESDAY, JUNE 21, 2023 6:00 P.M.

1. OPENING CEREMONIES

- a. Call Meeting to Order
- **b.** Flag Salute
- c. Roll Call

2. SELECTION OF CHAIR AND VICE-CHAIR FOR 2023 - 2024

3. ORAL COMMUNICATIONS

Persons wishing to speak on items or subjects other than those scheduled are requested to do so at this time. Please state your name and address for the record. In order to conduct a timely meeting, a 3-minute time limit per person has been established. Government Code Section 54954.2 prohibits the Commission from discussing or taking action on a specific item unless it appears on a posted agenda.

4. CONSENT AGENDA

a. Approval of Minutes – May 17, 2023

RECOMMENDED ACTION: Approve the minutes.

5. SCHEDULED MATTERS

a. DISCUSSION AND CONSIDERATION OF A BUS LOADING ZONE ON ESHELMAN AVENUE

Presented by Public Works Director Dillon

RECOMMENDED ACTION: That the Public Safety Traffic Commission recommend to the City Council to 1) Establish a bus loading zone from 7 a.m. to 9 a.m. and 12:30 p.m. to 3 p.m. on school days on the east side of Eshelman Avenue between a point 65 feet and point 125 feet south of 255th Street; and between a point 150 feet and a point 305 feet south of 255th Street; 2) Post Bus Loading signage; and 3) Install 30 feet of red curb

on the east side of Eshelman Avenue, at its intersection with 255th Street as shown on the attached sketch.

b. DISCUSSION AND CONSIDERATION OF NARBONNE AVENUE STRIPING TO PROVIDE WIDTH TO ADD CLASS II BICYCLE LANES IN EACH DIRECTION

Presented by Public Works Director Dillon

RECOMMENDED ACTION: That the Public Safety Traffic Commission recommend to the City Council: On Narbonne Avenue, from just north of Pacific Coast Highway to the southern City boundary, continue the striping pattern of one lane in each direction and continuous center turn which transitions into left turn bays at select intersections to provide width to add Class II bicycle lanes in each direction.

- c. SHERIFF DEPARTMENT UPDATES Informational only, no staff report.
- **d. STAFF UPDATES** Informational only, no staff report.

6. OTHER MATTERS

- **a.** "FOLLOW ME, I'M GANG AND DRUG FREE" WALK UPDATE Informational only, no staff report.
- b. "FOLLOW ME, I'M GANG AND DRUG FREE" WALK SUBCOMMITTEE UPDATE
- c. COMMISSIONER ITEMS
- d. COMMISSIONERS TO ATTEND CITY COUNCIL MEETINGS

The Tuesday, July 4, 2023, City Council meeting has been cancelled; Tuesday, July 18, 2023

7. ADJOURNMENT

The next regular meeting of the Public Safety and Traffic Commission is scheduled for Wednesday, July 19, 2023, at 6:00 p.m.

Written materials distributed to the Public Safety & Traffic Commission within 72 hours of the meeting are available for public inspection immediately upon distribution in the City Clerk's office at 24300 Narbonne Avenue, Lomita, California 90717. In compliance with the Americans with Disabilities Act, if you need special assistance to participate in this meeting, you should contact the office of the City Clerk at (310) 325-7110 (Voice) or the California Relay Service at 711. Notification 48 hours prior to the meeting will enable the City to make reasonable arrangements to assure accessibility to this meeting.

I hereby certify under penalty of perjury under the laws of the State of California that the foregoing agenda was posted not less than 72 hours prior to the meeting at the following locations: Lomita City Hall, Lomita Park, and uploaded to the City of Lomita website at https://lomitacity.com/agendas-minutes/.

Date Posted: June 16, 2023

Linda E. Abbott, CMC, Deputy City Clerk

MINUTES OF THE PUBLIC SAFETY AND TRAFFIC COMMISSION REGULAR MEETING WEDNESDAY, MAY 17, 2023

1. OPENING CEREMONIES

a. Call Meeting to Order

The regular meeting of the Lomita Public Safety and Traffic Commission was called to order by Chair Kurata at 6:04 p.m. on Wednesday, May 17, 2023, in the Commission Conference Room at Lomita City Hall, 24300 Narbonne Avenue, Lomita, California.

b. Flag Salute

The Public Safety and Traffic Commission led the salute to the flag.

c. Roll Call

PRESENT: Commissioners: Carmody, Mattingly, and Chair Kurata

ABSENT: Commissioners: Cozzolino and Vice-Chair Ballard

STAFF PRESENT: Public Works Director Dillon, Deputy Kellogg, and Deputy City Clerk Abbott

2. ORAL COMMUNICATIONS

There were no requests from the public to speak on Consent Agenda items or subjects other than those scheduled.

3. CONSENT AGENDA

a. Approval of Minutes – February 15, 2023

RECOMMENDED ACTION: Approve the minutes.

Commissioner Mattingly made a motion, seconded by Commissioner Carmody, to approve the minutes.

MOTION CARRIED by the following vote:

AYES: Commissioners: Carmody, Mattingly, and Chair Kurata

NOES: None

ABSENT: Commissioners: Cozzolino and Vice-Chair Ballard

4. SCHEDULED MATTERS

a. CAPITAL IMPROVEMENT PROJECTS UPDATE - Informational only

RECOMMENDED ACTION: Receive and file.

Director Dillon presented the update and responded to Commission questions. The CIP Master Plan has 23 projects programmed for FY22-23.

Commissioner Carmody made a motion, seconded by Commissioner Mattingly, to receive and file the update.

MOTION CARRIED by the following vote:

AYES: Commissioners: Carmody, Mattingly, and Chair Kurata

NOES: None

ABSENT: Commissioners: Cozzolino and Vice-Chair Ballard

b. TRAFFIC CALMING MEASURES UPDATE – Informational only

RECOMMENDED ACTION: Receive and file.

Director Dillon presented the update and responded to Commission questions. She stated that two community workshops will be held later this year relative to traffic calming measures in the City.

Commissioner Mattingly made a motion, seconded by Commissioner Carmody, to receive and file the update.

MOTION CARRIED by the following vote:

AYES: Commissioners: Carmody, Mattingly, and Chair Kurata

NOES: None

ABSENT: Commissioners: Cozzolino and Vice-Chair Ballard

c. "FOLLOW ME, I'M DRUG AND GANG-FREE" WALK UPDATE – Informational only, no staff report. *Poster contest judging to occur immediately following the adjournment

Deputy City Clerk Abbott presented the update on the event. All Commissioners present plan to attend.

d. SHERIFF DEPARTMENT UPDATES - Informational only, no staff report.

Deputy Kellogg had nothing to report.

e. STAFF UPDATES - Informational only, no staff report.

Director Dillon stated that the Technical Traffic Advisory Committee (TTAC) periodically receives requests from the public to investigate traffic-related matters in the City, and earlier today staff visited Fleming Middle School to look into the on-site signage.

Deputy City Clerk Abbott congratulated Commissioner Mattingly on his appointment to the Planning Commission and stated that newly appointed Public Safety and Traffic Commissioner Jessiqa Pace will attend the next meeting. General Plan Advisory Committee (GPAC) applications may be submitted through May 24.

5. OTHER MATTERS

a. **COMMISSIONER ITEMS**

Commissioner Carmody spoke of his attendance at the March 7, 2023, City Council meeting and mentioned that he heard someone was concerned with turning south onto Narbonne Avenue from Lomita Boulevard (heading west) due to traffic congestion and parked cars.

There was brief discussion relative to future changes to the "Follow Me, I'm Gang and Drug Free" Walk.

b. COMMISSIONERS TO ATTEND CITY COUNCIL MEETINGS

Chair Kurata will attend the Tuesday, June 6, 2023, City Council meeting; Commissioner Carmody will attend the Tuesday, June 20, 2023, City Council meeting.

6. ADJOURNMENT

As there was no further business to discuss, Chair Kurata adjourned the meeting at 6:30 p.m.

Respectfully submitted:

Linda E. Abbott, CMC, Deputy City Clerk



CITY OF LOMITA COMMISSION REPORT

TO: Public Safety & Traffic Commission Item No. SCH 5a

FROM: Carla Dillon, P.E., Public Works Director

MEETING DATE: June 21, 2023

SUBJECT: Discussion and Consideration of a Bus Loading Zone on Eshelman

Avenue

RECOMMENDATION

That the Public Safety Traffic Commission recommend to the City Council to:

- 1) Establish a bus loading zone from 7 a.m. to 9 a.m. and 12:30 p.m. to 3 p.m. on school days on the east side of Eshelman Avenue between a point 65 feet and point 125 feet south of 255th Street; and between a point 150 feet and a point 305 feet south of 255th Street;
- 2) Post Bus Loading signage; and
- 3) Install 30 feet of red curb on the east side of Eshelman Avenue, at its intersection with 255th Street as shown on attached sketch.

BACKGROUND

Staff received requests from Fleming Middle School staff and City Parking Enforcement to modify the signage and curb markings on the east side Eshelman Avenue from 254th Street to 257th Street to support the bus loading safety of the school. City staff has previously worked with Fleming Middle School staff to improve the bus loading and traffic on Walnut Street. Three to four busses drop off and pick up students in these locations along Eshelman Avenue and since this is not clearly marked bus loading, there are often cars parked along the curb causing the busses to extend into the driving lanes. In addition, school staff have placed traffic delineators to prevent cars from taking these spaces. The full report from Lomita's Traffic Advisor follows.

OPTIONS

- 1. Recommendation of the items to City Council
- 2. Not recommend the changes to City Council
- 3. Request staff consider alternate solutions

Attachment:
1. Traffic Advisor Report

Carla Diller

Prepared by:

Carla Dillon, P.E.

Public Works Director

June 8, 2023

TO: Carla Dillon

City of Lomita

FROM: Sharad Robertson

Los Angeles County Public Works

REQUEST FOR SCHOOL BUS LOADING ZONE ON ESHELMAN AVENUE BETWEEN 254TH STREET AND 257TH STREET

BACKGROUND

The City of Lomita received concerns regarding parking of school buses along Eshelman Avenue between 254th Street and 257th Street. The City would like to investigate if a school bus loading zone could help to mitigate the parking concerns along Eshelman Avenue between the subject limits.

EXISTING CONDITIONS

Eshelman Avenue is classified as a Minor Arterial roadway per the Federal Highway Administration California Road System maps. Eshelman Avenue runs in the north-south direction and is 60 feet wide. It is improved with curb, gutter, and sidewalk along both sides of the roadway. There is one travel and one bicycle lane in each direction, separated by a two-way left turn lane. Parking is allowed along both sides of the roadway, except during street sweeping hours. Fronting developments consist of single-family residential homes, a church, and school grounds along the west side of the roadway. Alexander Fleming Middle School's grounds front the east side of the roadway. The posted speed limit on Eshelman Avenue is 30 miles per hour (mph).

DISCUSSION

A review of the collision history on file with the Lomita Sheriff for the 5-year period ending January 31, 2023, revealed no midblock collisions along Eshelman Avenue between 254th Street and 257th Street.

A field review conducted on May 16, 2023, revealed that the existing signs and pavement markings were visible and unobstructed. Additionally, it was noted that there are existing school crosswalks at the intersections of Eshelman Avenue and 254th Street; and Eshelman Avenue and 255th Street. Furthermore, there is an existing white curb loading zone on the east side of Eshelman Avenue, between a point 74 feet and a point 164 feet south of 254th Street. Curbs are intermittently painted red along both sides of the roadway. It was noted that motorists were parked along both sides of the roadway, and that school buses were parked on the east side of Eshelman Avenue, south of 255th Street.

RECOMMENDATION

We recommend the following:


- Adopt a traffic regulation order establishing a school bus loading zone from 7 a.m. to 9 a.m., and from 12:30 p.m. to 3 p.m., school days only, on the east side of Eshelman Avenue between a point 65 feet and point 125 feet south of 255th Street; and between a point 150 feet and a point 305 feet south of 255th Street
- Install school bus loading signs as shown on attached sketch
- Install 30 feet of red curb on the east side of Eshelman Avenue, at its intersection with 255th Street as shown on attached sketch

LOS ANGELES COUNTY PUBLIC WORKS TRAFFIC AND SAFETY MOBILITY DIVISION

PHOTOGRAPHIC VISUAL FILE

Bus Loading Zone Request on Eshelman Avenue (City of Lomita)

Date Taken: May 16, 2023 PHOTOS BY: SR



1 Eshelman Avenue, north of 255th Street, facing southwest



Eshelman Avenue at 255th Street facing southwest

LOS ANGELES COUNTY PUBLIC WORKS TRAFFIC AND SAFETY MOBILITY DIVISION


PHOTOGRAPHIC VISUAL FILE

Bus Loading Zone Request on Eshelman Avenue (City of Lomita)

Date Taken: May 16, 2023 PHOTOS BY: SR



3 Eshelman Avenue at 255th Street facing west




Eshelman Avenue, south of 255th Street, facing northwest

LOS ANGELES COUNTY PUBLIC WORKS TRAFFIC AND SAFETY MOBILITY DIVISION


PHOTOGRAPHIC VISUAL FILE

Bus Loading Zone Request on Eshelman Avenue (City of Lomita)

Date Taken: May 16, 2023 PHOTOS BY: SR



5 Eshelman Avenue, south of 255th Street, facing northwest



Eshelman Avenue, south of 255th Street, facing south

Los Angeles County Public Works Traffic Collision History Report Midblock Collisions

5/17/2023

Arterial: ESHELMAN AVENUE

Limit 1: 254TH STREET Limit 2: 257TH STREET

Date Range Reported: 02/01/2018 - 01/31/2023

Total Number of Collisions: 0

Total Number of Persons Injured: 0

Total Number of Persons Severely Injured:: 0

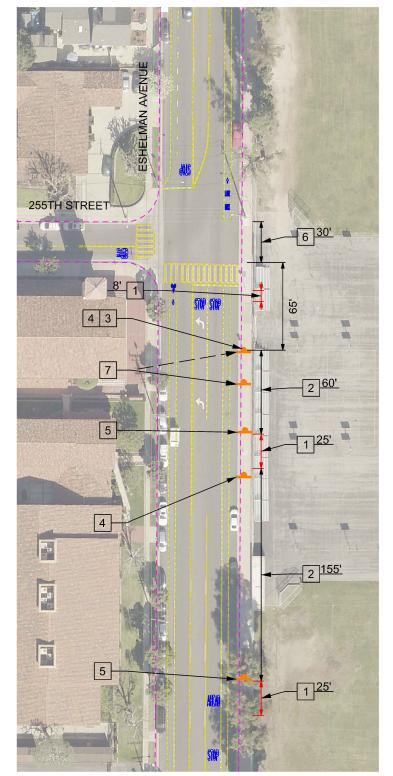
Total Number of Persons Killed: 0



Seq.	Date	Time	Location	Dist.	Dir.	Collision	Motor Veh	Dir. of	Movement	Dir. of	Movement	DCE	Ini	Severe	Kill
No.	Date	Time	Location	Dist.	DII.	Pattern	Involved With	Travel 1	Prec. Coll. 1	Travel 2	Prec. Coll. 2	rei	,	Jevere	KIII

No records to display.





NOTES:

SDD

- 1 EXISTING RED CURB. LENGTH AS SHOWN.
- PROPOSED SCHOOL BUS LOADING ZONE.
- REMOVE ROAD-SIDE SIGN POST.
- 4 INSTALL R24A(CA)(MOD)(R) ON NEW ROAD-SIDE SIGN POST.
- INSTALL R24A(CA)(MOD)(L) ON NEW ROAD-SIDE SIGN POST.
- 6 INSTALL RED CURB. LENGTH AS SHOWN.
- 7 RELOCATE EXISTING SIGNS TO NEW ROAD-SIDE SIGN POST.

PARKING

SIGNING LEGEND

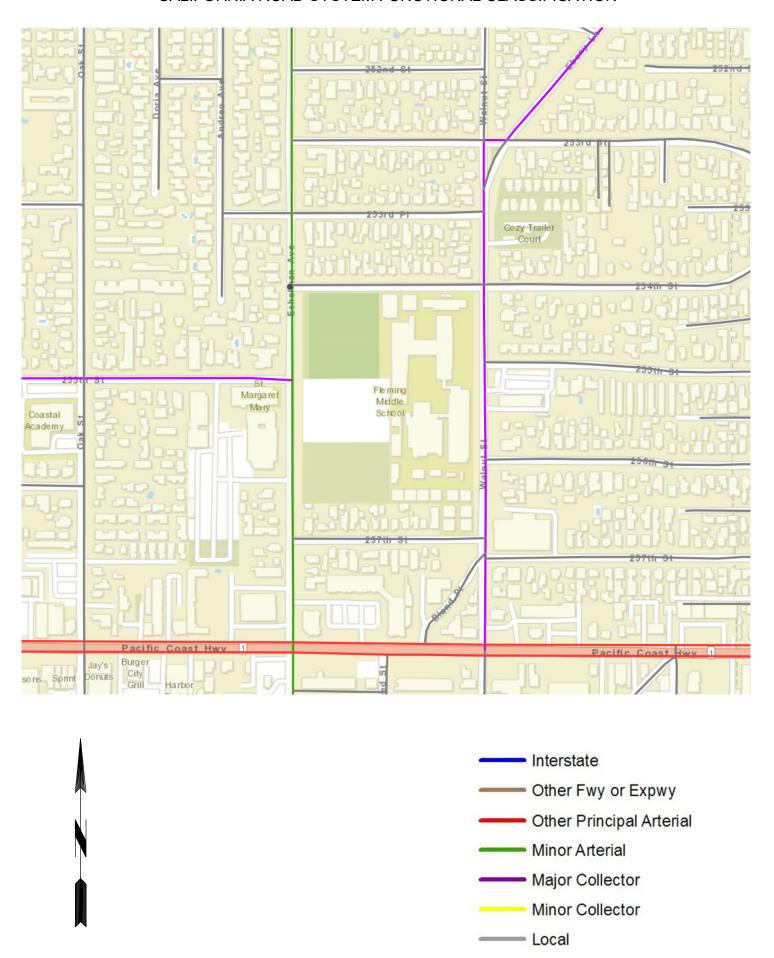
SCHOOL BUS ONLY 7 TO 9 AM 12:30 TO 3 PM SCHOOL DAYS

R24A(CA)(MOD)(R) NOT TO SCALE



R24A(CA)(MOD)(L) NOT TO SCALE

CALIFORNIA ROAD SYSTEM FUNCTIONAL CLASSIFICATION





CITY OF LOMITA COMMISSION REPORT

TO: Public Safety & Traffic Commission Item No. SCH 5b

FROM: Carla Dillon, P.E., Public Works Director

MEETING DATE: June 21, 2023

SUBJECT: Discussion and Consideration of Narbonne Avenue Striping to

Provide Width to Add Class II Bicycle Lanes in Each Direction

RECOMMENDATION

That the Public Safety Traffic Commission recommend to the City Council: On Narbonne Avenue, from just north of Pacific Coast Highway to the southern City boundary, continue the striping pattern of one lane in each direction and continuous center turn which transitions into left turn bays at select intersections to provide width to add Class II bicycle lanes in each direction.

BACKGROUND

In 2017, following a County evaluation, the City Council approved changes to restripe Narbonne Avenue to its current configuration from the northern city boundary to just north of Pacific Coast Highway in conjunction with a street pavement project. While the City is in the design phase of a street reconstruction project for Narbonne Avenue south of Pacific Coast Highway, decisions need to be made prior to finalizing the plans as the pavement substructure design may vary for a traffic lane versus a parking or bike lane. The change in 2017, with a single lane in each direction with the center turn lane, provided benefits to ease traffic concerns north of Pacific Coast Highway, and the City's Technical Traffic Advisory Committee has received concerns with speed, visibility, and parking along Narbonne Avenue which remains in its original striping pattern.

If recommended and Council approves, the City's design consultant will complete the design, and City Council will approve the final design prior to awarding the contract for construction. The final design will incorporate details, such as right turn lane pocket and no parking within a certain distance from the intersection.

OPTIONS:

- 1. Recommendation to City Council
- 2. Request staff consider alternate solutions

ATTACHMENTS:

- 2017 Traffic Advisor Report
 2023 Traffic Consultant Report

Prepared by:

Carla Diller

Carla Dillon, P.E. Public Works Director Attachment 1

July 27, 2017

TO: Mark McAvoy, Public Works Director

City of Lomita

FROM: Irena Guilmette

Traffic Advisor

CONSIDERATION OF A REQUEST TO RESTRIPE NARBONNE AVENUE BETWEEN PACIFIC COAST HIGHWAY AND LOMITA BOULEVARD

At the March 7, 2017, Lomita City Council Meeting, the Council was presented with a proposal to restripe a portion of Narbonne Avenue between Pacific Coast Highway and Lomita Boulevard. This roadway reconfiguration was to be completed due to the upcoming pavement rehabilitation project on Narbonne Avenue that is slated to begin construction soon. After hearing the Staff report, the City Council made a motion to continue this matter after a more comprehensive traffic study was conducted by Los Angeles County.

Existing Conditions

This segment of Narbonne Avenue is classified as a minor arterial roadway on the 2013 Functional Classification System's California Road System maps on file with the Federal Highway Administration. It is an undivided highway striped for two lanes of travel in each direction with on-street parking. The roadway has curb, gutter and sidewalk on both sides. Narbonne Avenue is signalized at Lomita Boulevard, 250th Street, 255th Street and Pacific Coast Highway. Between Lomita Boulevard and 250th Street, the abutting property consists of commercial and residential properties with the Lomita Magnet Elementary School located on the northwest corner of 247th Street and Narbonne Avenue. Between 250th Street and Pacific Coast Highway, there is a mix of commercial, multiple-dwelling residential and single-family residential development. The 0.90 mile Narbonne Avenue corridor between Pacific Coast Highway and Lomita Boulevard has a posted speed limit of 35 miles per hour (mph), and the average daily traffic is approximately 14,300 vehicles per day.

Proposed Conditions

This roadway reconfiguration would reallocate road space to one lane in each direction, a center two-way left-turn lane, a Class II bicycle lane in each direction with parking to remain on both sides of the roadway. The striping at the signalized intersections of Narbonne Avenue at 250th Street and 255th Street would transition the two-way left turn lanes into dedicated left turn lanes for both northbound and southbound Narbonne Avenue. The striping at the signalized intersection of Lomita Boulevard would remain the same except for the extension of the northbound left turn lane and the addition of dedicated right turn lanes on Lomita Boulevard. The existing striping at the signalized intersection of Pacific Coast Highway would remain the same. Traffic signal timing on Narbonne Avenue at the signalized intersections would need to be modified to accommodate the reconfigured roadway.

Traffic Analysis Methodology

The County of Los Angeles considers any roadway with less than 20,000 vehicles per day to be an ideal lane reconfiguration candidate and a roadway with less than 15,000 vehicles

per day wouldn't require a level of service (LOS) analysis. Although Narbonne Avenue has less than 15,000 vehicles per day, for purposes of this study, the County conducted a LOS analysis at the intersection of Narbonne Avenue and Lomita Boulevard due to traffic concerns raised by the public at the March 7, 2017, City of Lomita Council Meeting. Based on the analysis, LOS ratings ranging from A through F were assigned to this intersection, with A representing free flow, and F representing congested conditions. The following table represents the LOS for the intersection of Narbonne Avenue at Lomita Boulevard:

Intersection	Peak		ting itions		ting itions		ject itions	Pro Cond	,
Narbonne Avenue			16)		35)		16)	(20	
at		LOS	V/C	LOS	V/C	LOS	V/C	LOS	V/C
Lomita Boulevard	AM	D	0.85	D	0.88	С	0.81	D	0.84
	PM	Е	0.97	F	1.01	E	0.91	E	0.95



Indicates inadequate northbound and southbound left-turn lane storage capacity Indicates adequate northbound and southbound left-turn lane storage capacity

According to the County's General Plan, acceptable LOS is considered on a case-by-case basis with LOS D generally being the minimum desired. LOS ratings below D may be acceptable according to the County's General Plan if the project supports the General Plan goals, such as creating an efficient multimodal transportation system that serves the needs of all residents, and promoting active transportation.

Based on the analysis, the intersection studied was categorized into the following groupings:

LOS A through D

Implementation of roadway configuration is not expected to result in traffic congestion at this intersection.

LOS E

Implementation of roadway reconfiguration is expected to result in traffic congestion at this intersection. However, LOS ratings below D may be acceptable according to the County's General Plan if the project supports the General Plan goal of promoting active transportation. The benefits, if implemented, should outweigh the traffic congestion impacts at this intersection.

LOS F with Adequate Turn-Lane Capacity

Implementation of roadway reconfiguration is expected to result in severe traffic congestion at this intersection. However, turn-lane capacities are adequate to accommodate the forecasted queue lengths. The benefits, , if implemented, should substantially outweigh the traffic congestion impacts at this intersection.

LOS F with Inadequate Turn-Lane Capacity

Implementation of roadway reconfiguration is expected to result in severe traffic

congestion at this intersection. Furthermore, extending the length of the turn-lanes to accommodate the forecasted queue is not feasible due to site-specific constraints. Implementation of roadway reconfiguration is not advisable along the roadways approaching this intersection.

O No Change to LOS

For purposes of analysis, the intersection configuration is not expected to change at this location. Lane configurations from roadway reconfiguration will transition to join existing striping conditions approaching this intersection.

Although the LOS at the intersection of Narbonne Avenue at Lomita Boulevard shows a LOS of E during the PM peak hours, the northbound and southbound left-turn capacity goes from inadequate to adequate with the intersection lane changes.

Benefits of lane reconfiguration along Narbonne Avenue

Pedestrians

 Pedestrian crossing of Narbonne Avenue may be easier and safer due to a reduction in the number of lanes to cross which reduces potential conflicts between pedestrians and vehicles.

Bicyclists

- Increase in Active Transportation by providing bike lanes which meets the goals of Complete Streets and Healthy Design.
- Increase in the safety and comfort of bicyclists by providing a striped space on the roadway. The National Association of City Transportation Officials (NACTO) advocates the benefits of bike lanes, including increased bicyclist comfort and confidence on busy streets, separation between bicyclists and automobiles, increased predictability of bicycles and motorists positioning and interaction, increased total capacities of streets carrying mixed bicycle and motor vehicle traffic and a visual reminder to motorists of bicyclists' right to the street.

Emergency Vehicles

 Adding a 2-way left-turn lane would create unimpeded lanes that can be used by emergency vehicles or motorists needing to pull over to provide through movement of emergency responders.

Motorists

- Reduce specific types of traffic collisions. Per the U.S. Department of Transportation Federal Highway Administration, roadway configurations such as this may have a crash reduction of 19 percent on corridors within suburban areas surrounding larger cities.
- Reduce intersection conflicts.
- Enhance intersection sight distance.
- Reduces left-turn conflicts at intersections and midblock locations.
- Reduce vehicle travel speeds because having additional lanes during non-peak hours encourages people to speed.
- Provide continuous turning lanes for left-turning vehicles which may potentially reduce mid-block delay and weaving.

Community

Improve business because people who walk or use bikes spend more money.

Cost-Effective

 Implementing roadway design during the upcoming pavement rehabilitation project on Narbonne Avenue is cost-effective because there is no need to grind out existing striping.

Left Turn Access at signalized intersections

 Left turn access for northbound and southbound Narbonne Avenue will be enhanced because dedicated left turn lanes will be installed at the signalized intersections of 250th Street and 255th Street. This will enhance visibility for left turning motorists as well as reduce left-turn collision potential.

Conclusions

Recognizing there are factors in addition to LOS that have bearing upon the suitability of roadway reconfiguration on Narbonne Avenue, it is recommended the City consider implementing these striping changes by weighing the potential benefits of facilitating multimodal transportation which supports the City of Lomita's recently adopted Complete Streets policy.



June 8, 2023

MEMORANDUM

To: Suzanne Moubayed, MS, EIT

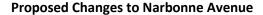
David Evans and Associates, Inc.

From: James M. Daisa, TE

RE: PRELIMINARY TRAFFIC OPERATIONS ASSESMENT OF NARBONNE / PACIFIC COAST HIGHWAY

INTERSECTION WITH PROPOSED IMPROVEMENTS

This memorandum summarizes a preliminary operations assessment of the intersection of Narbonne Avenue and Pacific Coast Highway in the City of Lomita with implementation of proposed lane reconfigurations.



Narbonne Avenue currently is a four-lane undivided street except at major signalized intersections where a left turn bay is provided. The proposed configuration—a "road diet"—of Narbonne Avenue is to provide one lane in each direction and a continuous center turn lane which transitions into left turn bays at select intersections to provide width to add Class II bicycle lanes in each direction. On-street parking remains as currently configured.

Intersection Capacity Analysis Methodology

With limited traffic volume data, a capacity analysis was performed to identify one of three possible operational conditions with implementation of the proposed road diet: intersection operates below capacity, intersection operates near capacity, intersection operates over capacity. The city's level of service standard is LOS D.

Available traffic data was limited. The city provided an Engineering & Traffic Survey for establishing speed limits on Narbonne Avenue prepared in 2021 which included daily traffic counts divided into hourly volumes by direction. Bi-directional volumes on Narbonne Avenue for the PM peak hour were available north and south of the Pacific Coast Highway. Peak hour volumes for Pacific Coast Highway were derived from Caltrans' Traffic Census Program bi-directional peak hour volume data for the year 2021. Caltrans count data was limited to Pacific Coast Highway at Route 231 and at Crenshaw Boulevard.

Intersection turn movements at Narbonne Avenue and Pacific Coast Highway were estimated based on an assumed percentage of directional traffic volumes turning left and right at the approaches of the intersection. The percentages were adjusted so that the departure volumes matched the contributing approach turning volumes as close as possible. The resulting intersection turning movements are rough approximations, but conservative.

Results of Analysis

Based on the assumptions described above, the PM peak hour capacity analysis results in an overall LOS C (see Attachment D) with the northbound and southbound approaches of Narbonne Avenue operating at a LOS D. This finding falls under the operational condition of "intersection operates below capacity".

\ Attachments:

Attachment A – Peak Hour Traffic Data for Narbonne Avenue

Attachment B - Excerpt from Caltrans Peak Hour Volume Data (Year 2021)

Attachment C - Derivation of Turning Movements from Directional Link Volumes

Attachment D - PM Peak Hour Capacity Analysis of PCH and Narbonne Ave



ATTACHMENT A PEAK HOUR TRAFFIC DATA FOR NARBONNE AVENUE



NARBONNE AVENUE

(Between Lomita Boulevard and the Rolling Hills Estates City Boundary south of Pacific Coast Highway)

Engineering and Traffic Survey (E&TS)

Prepared by: Irena Guilmette, T.E. #2259 City of Lomita Traffic Advisor Los Angeles County Public Works September 2021



NARBONNE AVENUE TRAFFIC VOLUMES

9/7/21, 3:07 PM ADT Report

Los Angeles County Department of Public Works 24 Hour Traffic Count

Access Date: 9/7/21 3:07 PM **Count Date:** 8/13/2021 Friday

Conditions: Clear

Location: NARBONNE AVENUE S/O 248TH STREET

Report ID: HOME 587V

	N/E	3	S/B	}	Tota	ન		N/B		S/E	3	Tota	al
Time	15'	Hour	15'	Hour	15'	Hour	Time	15'	Hour	15'	Hour	15'	Hour
12:00 AM	13	33	11	41	24	74	12:00 PM	108	434	122	452	230	886
12:15 AM	6	28	13	34	19	62	12:15 PM	113	414	120	434	233	848
12:30 AM	7	27	9	27	16	54	12:30 PM	102	411	103	422	205	833
12:45 AM	7	20	8	23	15	43	12:45 PM	111	413	107	417	218	830
1:00 AM	8	14	4	16	12	30	1:00 PM	88	398	104	411	192	809
1:15 AM	5	8	6	14	11	22	1:15 PM	110	414	108	443	218	857
1:30 AM	0	4	5	10	5	14	1:30 PM	104	393	98	433	202	826
1:45 AM	1	8	1	13	2	21	1:45 PM	96	411	101	454	197	865
2:00 AM	2	12	2	14	4	26	2:00 PM	104	430	136	454	240	884
2:15 AM	1	11	2	14	3	25	2:15 PM	89	441	98	436	187	877
2:30 AM	4	13	8	14	12	27	2:30 PM	122	448	119	454	241	902
2:45 AM	5	10	2	10	7	20	2:45 PM	115	433	101	471	216	904
3:00 AM	1	10	2	9	3	19	3:00 PM	115	428	118	502	233	930
3:15 AM	3	12	2	12	5	24	3:15 PM	96	425	116	499	212	924
3:30 AM	1	11	4	12	5	23	3:30 PM	107	446	136	526	243	972
3:45 AM	5	21	1	12	6	33	3:45 PM	110	445	132	516	242	961
4:00 AM	3	25	5	18	8	43	4:00 PM	112	413	115	501	227	914
4:15 AM	2	35	2	15	4	50	4:15 PM	117	404	143	505	260	909
4:30 AM	11	44	4	17	15	61	4:30 PM	106	383	126	512	232	895
4:45 AM	9	44	7	20	16	64	4:45 PM	78	395	117	525	195	920
5:00 AM	13	69	2	21	15	90	5:00 PM	103	412	119	508	222	920
5:15 AM	11	83	4	31	15	114	5:15 PM	96	381	150	506	246	887
5:30 AM	11	93	7	45	18	138	5:30 PM	118	389	139	470	257	859
5:45 AM	34	125	8	60	42	185	5:45 PM	95	363	100	426	195	789
6:00 AM	27	131	12	77	39	208	6:00 PM	72	339	117	419	189	758
6:15 AM	21	158	18	101	39	259	6:15 PM	104	348	114	386	218	734
6:30 AM	43	203	22	130	65	333	6:30 PM	92	322	95	365	187	687
6:45 AM	40	237	25	152	65	389	6:45 PM	71	304	93	351	164	655
7:00 AM	54	282	36	193	90	475	7:00 PM	81	302	84	340	165	642
7:15 AM	66	333	47	227	113	560	7:15 PM	78	280	93	339	171	619
7:30 AM	77	359	44	244	121	603	7:30 PM	74	262	81	318	155	580
7:45 AM	85	395	66	263	151	658	7:45 PM	69	240	82	296	151	536
8:00 AM	105	407	70	282	175	689	8:00 PM	59	222	83	277	142	499
8:15 AM	92	414	64	306	156	720	8:15 PM	60	201	72	253	132	454
8:30 AM	113	427	63	325	176	752	8:30 PM	52	190	59	228	111	418
8:45 AM	97	429	85	342	182	771	8:45 PM	51	171	63	219	114	390
9:00 AM	112	444	94	365	206	809	9:00 PM	38	146	59	205	97	351
9:15 AM	105	420	83	342	188	762	9:15 PM	49	137	47	177	96	314
9:30 AM	115	434	80	340	195	774	9:30 PM	33	106	50	169	83	275
9:45 AM	112	431	108	361	220	792	9:45 PM	26	93	49	147	75	240
10:00 AM	88	414	71	349	159	763	10:00 PM	29	86	31	129	60	215
10:15 AM	119	447	81	376	200	823		18	81		123	57	204
10:30 AM	112	440	101	389	213	829	10:15 PM 10:30 PM	20	73	39 28	114	48	187
10:45 AM 11:00 AM	95 121	456 480	96 08	420 432	191 219	876 912	10:45 PM	19 24	70 62	31 25	99 93	50 49	169 155
			98 04				11:00 PM		02	25 30	93		100
11:15 AM	112	467 469	94	456 493	206	923	11:15 PM	10 17		30		40 30	
11:30 AM	128	468 442	132	482 453	260	950 905	11:30 PM	17 11		13 25		30 36	
11:45 AM	119	442	108	453	227	895	11:45 PM	11		25		36	

24 H	our	AM Pea	k Hour	PM Pea	k Hour
Direction	Volume	Time	Volume	Time	Volume
Total	12101	11:30 AM	950	3:30 PM	972
N/B	5993	11:00 AM	480	2:30 PM	448
S/B	6108	11:30 AM	482	3:30 PM	526

9/7/21, 3:07 PM ADT Report

Los Angeles County Department of Public Works 24 Hour Traffic Count

Access Date: 9/7/21 3:04 PM **Count Date:** 8/13/2021 Friday

Conditions: Clear

Location: NARBONNE AVENUE S/O 254TH STREET

Report ID: HOME 588V

	N/E	3	S/B	}	Tota	al .		N/E	3	S/E	3	Tota	al
Time	15'	Hour	15'	Hour	15'	Hour	Time	15'	Hour	15'	Hour	15'	Hou
12:00 AM	7	29	12	32	19	61	12:00 PM	110	416	122	455	232	871
12:15 AM	9	28	11	25	20	53	12:15 PM	96	407	114	445	210	852
12:30 AM	6	24	5	19	11	43	12:30 PM	103	411	125	418	228	829
12:45 AM	7	18	4	18	11	36	12:45 PM	107	411	94	397	201	808
1:00 AM	6	13	5	15	11	28	1:00 PM	101	410	112	407	213	817
1:15 AM	5	9	5	13	10	22	1:15 PM	100	414	87	428	187	842
1:30 AM	0	8	4	11	4	19	1:30 PM	103	420	104	449	207	869
1:45 AM	2	10	1	13	3	23	1:45 PM	106	419	104	449	210	868
2:00 AM	2	12	3	14	5	26	2:00 PM	105	403	133	448	238	851
2:15 AM	4	16	3	12	7	28	2:15 PM	106	420	108	443	214	863
2:30 AM	2	15	6	12	8	27	2:30 PM	102	415	104	450	206	865
2:45 AM	4	15	2	11	6	26	2:45 PM	90	406	103	475	193	881
3:00 AM	6	14	1	13	7	27	3:00 PM	122	437	128	510	250	947
3:15 AM	3	12	3	16	6	28	3:15 PM	101	416	115	515	216	931
3:30 AM	2	13	5	18	7	31	3:30 PM	93	432	129	538	222	970
3:45 AM	3	21	4	24	7	45	3:45 PM	121	448	138	533	259	981
4:00 AM	4	28	4	27	8	55	4:00 PM	101	421	133	530	234	951
4:15 AM	4	28	5	28	9	56	4:15 PM	117	422	138	553	255	975
4:30 AM	10	34	11	31	21	65	4:30 PM	109	401	124	550	233	951
4:45 AM	10	37	7	31	17	68	4:45 PM	94	392	135	563	229	955
5:00 AM	4	51	5	31	9	82	5:00 PM	102	391	156	524	258	915
5:15 AM	10	66	8	43	18	109	5:15 PM	96	367	135	495	231	862
5:30 AM	13	74	11	58	24	132	5:30 PM	100	353	137	457	237	810
5:45 AM	24	95	7	66	31	161	5:45 PM	93	327	96	420	189	747
6:00 AM	19	107	, 17	90	36	197	6:00 PM	78	316	127	408	205	724
6:15 AM	18	137	23	110	41	247	6:15 PM	82	321	97	366	179	687
6:30 AM	34	172	19	133	53	305	6:30 PM	74	317	100	355	174	672
6:45 AM	36	207	31	164	67	371	6:45 PM	82	322	84	321	166	643
7:00 AM	49	253	37	207	86	460	7:00 PM	83	301	85	298	168	599
7:15 AM	53	272	46	237	99	509	7:15 PM	78	280	86	283	164	563
7:30 AM	69	312	50	253	119	565	7:30 PM	79	260	66	272	145	532
7:45 AM	82	345	74	272	156	617	7:45 PM	61	240	61	272	122	512
8:00 AM	68	369	67	286	135	655	8:00 PM	62	223	70	260	132	483
8:15 AM	93	387	62	302	155	689	8:15 PM	58	197	75	235	133	432
8:30 AM	102	391	69	326	171	717	8:30 PM	59	185	66	213	125	398
8:45 AM	102	390	88	339	194	729	8:45 PM	44	152	49	184	93	336
9:00 AM	86	377	83	353	169	730	9:00 PM	36	130	49 45	172	93 81	302
9:15 AM	97	377 377				730 717				53			
			86 82	340	183		9:15 PM	46 26	121		157	99	278
9:30 AM	101	391	82	344	183	735	9:30 PM	26	95 00	37	140	63	235
9:45 AM	93	381	102	371	195	752	9:45 PM	22	96	37	132	59	228
10:00 AM	86	391	70	361	156	752	10:00 PM	27	94	30	113	57 50	207
10:15 AM	111	425	90	392	201	817	10:15 PM	20	86	36	107	56 50	193
10:30 AM	91	415	109	392	200	807	10:30 PM	27	79	29	87	56	166
10:45 AM	103	416	92	401	195	817	10:45 PM	20	63	18	72	38	135
11:00 AM	120	433	101	419	221	852	11:00 PM	19	52	24	69	43	121
11:15 AM	101	423	90	440	191	863	11:15 PM	13		16		29	
11:30 AM	92	418	118	464	210	882	11:30 PM	11		14		25	
11:45 AM	120	429	110	471	230	900	11:45 PM	9		15		24	

24 H	our	AM Pea	k Hour	PM Pea	k Hour
Direction	Volume	Time	Volume	Time	Volume
Total	11713	11:45 AM	900	3:45 PM	981
N/B	5671	11:00 AM	433	3:45 PM	448
S/B	6042	11:45 AM	471	4:45 PM	563

9/7/21, 3:08 PM ADT Report

Los Angeles County Department of Public Works 24 Hour Traffic Count

Access Date: 9/7/21 3:08 PM **Count Date:** 8/13/2021 Friday

Conditions: Clear

Location: NARBONNE AVENUE N/O PACIFIC COAST HIGHWAY

Report ID: HOME 589V

		_							_				
Time	N/ 15'	В Hour	S/B 15'		Tota 15'		Time	15'	/B Hour	S/E 15'		Tota 15'	ll Hour
				Hour		Hour					Hour		
12:00 AM	8	32	12	30	20	62	12:00 PM	44	172	94	382	138	554
12:15 AM	10	27	9	23	19	50	12:15 PM	41	169	80	396	121	565
12:30 AM	9	21	4	14	13	35	12:30 PM	39	162	91	397	130	559
12:45 AM	5	13	5	14	10	27	12:45 PM	48	171	117	419	165	590
1:00 AM	3	10	5	10	8	20	1:00 PM	41	177	108	391	149	568
1:15 AM	4	10	0	11	4	21	1:15 PM	34	181	81	367	115	548
1:30 AM	1	11	4	14	5	25	1:30 PM	48	207	113	366	161	573
1:45 AM	2	12	1	17	3	29	1:45 PM	54	248	89	366	143	614
2:00 AM	3	13	6	19	9	32	2:00 PM	45	280	84	359	129	639
2:15 AM	5	15	3	14	8	29	2:15 PM	60	306	80	378	140	684
2:30 AM	2	11	7	14	9	25	2:30 PM	89	317	113	393	202	710
2:45 AM	3	11	3	15	6	26	2:45 PM	86	294	82	373	168	667
3:00 AM	5	11	1	16	6	27	3:00 PM	71	264	103	378	174	642
3:15 AM	1	8	3	20	4	28	3:15 PM	71	261	95	374	166	635
3:30 AM	2	14	8	24	10	38	3:30 PM	66	264	93	384	159	648
3:45 AM	3	14	4	32	7	46	3:45 PM	56	278	87	408	143	686
4:00 AM	2	15	5	39	7	54	4:00 PM	68	292	99	411	167	703
4:15 AM	7	18	7	39	14	57	4:15 PM	74	303	105	408	179	711
4:30 AM	2	16	16	39	18	55	4:30 PM	80	295	117	404	197	699
4:45 AM	4	29	11	42	15	71	4:45 PM	70	293	90	391	160	684
5:00 AM	5	43	5	42	10	85	5:00 PM	79	272	96	376	175	648
5:15 AM	5	51	7	59	12	110	5:15 PM	66	247	101	383	167	630
5:30 AM	15	65	19	91	34	156	5:30 PM	78	218	104	348	182	566
5:45 AM	18	74	11	96	29	170	5:45 PM	49	194	75	327	124	521
6:00 AM	13	92	22	126	35	218	6:00 PM	54	201	103	328	157	529
6:15 AM	19	118	39	144	58	262	6:15 PM	37	201	66	319	103	520
6:30 AM	24	137	24	162	48	299	6:30 PM	54	222	83	348	137	570
6:45 AM	36	179	41	195	77	374	6:45 PM	56	230	76	330	132	560
7:00 AM	39	221	40	235	79	456	7:00 PM	54	231	94	334	148	565
7:15 AM	38	246	57	265	95	511	7:15 PM	58	232	95	323	153	555
7:30 AM	66	259	57	259	123	518	7:30 PM	62	223	65	306	127	529
7:45 AM	78	283	81	294	159	577	7:45 PM	57	216	80	303	137	519
8:00 AM	64	282	70	299	134	581	8:00 PM	55	205	83	278	138	483
8:15 AM	51	267	51	292	102	559	8:15 PM	49	180	78	235	127	415
8:30 AM	90	274	92	320	182	594	8:30 PM	55	172	62	210	117	382
8:45 AM	77	246	86	308	163	554	8:45 PM	46	139	55	185	101	324
9:00 AM	49	233	63	333	112	566	9:00 PM	30	116	40	169	70	285
9:15 AM	58	265	79	357	137	622	9:15 PM	41	106	53	165	94	271
9:30 AM	62	282	80	367	142	649	9:30 PM	22	86	37	149	59	235
9:45 AM	64	286	111	378	175	664	9:45 PM	23	91	39	134	62	225
10:00 AM	81	290	87	345	168	635	10:00 PM	20	85	36	121	56	206
10:15 AM	75	294	89	360	164	654	10:15 PM	21	75	37	100	58	175
10:30 AM	66	304	91	358	157	662	10:30 PM	27	70	22	83	49	153
10:45 AM	68	296	78	393	146	689	10:45 PM	17	54	26	78	43	132
11:00 AM	85	290 267	102	397	187	664	11:00 PM	10	43	15	66	25	109
11:15 AM	85	226	87	389	172	615	11:15 PM	16	40	20	00	36	108
11:30 AM	58	182	126	382	184	564	11:30 PM	11		17		28	
11:45 AM	39	163	82	362 347	121	510	11:45 PM	6		14		20	
III.43 AW	აყ	103	UΖ	J41	141	310	11.45 PW	Ü		14		20	

24 H	our	AM Pea	k Hour	PM Pea	k Hour
Direction	Volume	Time	Volume	Time	Volume
Total	9331	10:45 AM	689	4:15 PM	711
N/B	3847	10:30 AM	304	2:30 PM	317
S/B	5484	11:00 AM	397	12:45 PM	419

9/7/21, 3:09 PM ADT Report

Los Angeles County Department of Public Works 24 Hour Traffic Count

Access Date: 9/7/21 3:09 PM **Count Date:** 8/13/2021 Friday

Conditions: Clear

Location: NARBONNE AVENUE S/O PACIFIC COAST HIGHWAY

Report ID: HOME 590V

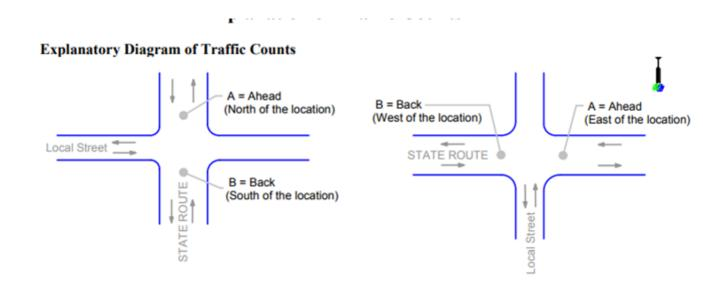
	N/B		S/B Total			<u> </u>		N/E	3	S/E	3	Tot	al
Time	15'	Hour	15'	Hour	15'	Hour	Time	15'	Hour	15'	Hour	15'	Но
12:00 AM	8	31	11	39	19	70	12:00 PM	130	444	111	458	241	90
12:15 AM	8	28	14	32	22	60	12:15 PM	88	441	118	459	206	90
12:30 AM	10	25	11	24	21	49	12:30 PM	112	487	113	457	225	9
12:45 AM	5	18	3	17	8	35	12:45 PM	114	488	116	463	230	95
1:00 AM	5	17	4	18	9	35	1:00 PM	127	487	112	476	239	96
1:15 AM	5	17	6	21	11	38	1:15 PM	134	472	116	504	250	9
1:30 AM	3	15	4	18	7	33	1:30 PM	113	450	119	517	232	90
1:45 AM	4	14	4	19	8	33	1:45 PM	113	442	129	530	242	9
2:00 AM	5	17	7	18	12	35	2:00 PM	112	433	140	507	252	9.
2:15 AM	3	16	3	15	6	31	2:15 PM	112	416	129	481	241	8
2:30 AM	2	14	5	16	7	30	2:30 PM	105	396	132	486	237	8
2:45 AM	7	14	3	14	10	28	2:45 PM	104	395	106	502	210	89
3:00 AM	4	14	4	15	8	29	3:00 PM	95	399	114	536	209	9:
3:15 AM	1	15	4	15	5	30	3:15 PM	92	422	134	550	226	9
3:30 AM	2	18	3	15	5	33	3:30 PM	104	422	148	556	252	9
3:45 AM	7	25	4	21	11	46	3:45 PM	108	418	140	572	248	9
4:00 AM	5	30	4	23	9	53	4:00 PM	118	412	128	572 578	246	9
4:15 AM	4	42	4	22	8	64	4:15 PM	92	397	140	613	232	10
	9	60	9	23	18	83	4:30 PM	100	402	164	647	264	10
4:30 AM	12	68	6	23 32	18	100	4:45 PM	100	402 406	146	637	248	10
4:45 AM													
5:00 AM	17	92	3	53	20	145	5:00 PM	103	420	163	623	266	10
5:15 AM	22	104	5	70	27	174	5:15 PM	97	400	174	600	271	10
5:30 AM	17	118	18	109	35	227	5:30 PM	104	383	154	526	258	9
5:45 AM	36	151	27	126	63	277	5:45 PM	116	357	132	494	248	8
6:00 AM	29	168	20	153	49	321	6:00 PM	83	315	140	466	223	7
6:15 AM	36	189	44	191	80	380	6:15 PM	80	302	100	407	180	7
6:30 AM	50	233	35	197	85	430	6:30 PM	78	274	122	414	200	6
6:45 AM	53	283	54	219	107	502	6:45 PM	74	264	104	372	178	6
7:00 AM	50	334	58	233	108	567	7:00 PM	70	243	81	346	151	5
7:15 AM	80	383	50	231	130	614	7:15 PM	52	222	107	345	159	5
7:30 AM	100	414	57	256	157	670	7:30 PM	68	211	80	316	148	5
7:45 AM	104	450	68	279	172	729	7:45 PM	53	197	78	312	131	5
8:00 AM	99	478	56	303	155	781	8:00 PM	49	190	80	303	129	4
8:15 AM	111	470	75	324	186	794	8:15 PM	41	168	78	287	119	4
8:30 AM	136	459	80	321	216	780	8:30 PM	54	177	76	277	130	4
8:45 AM	132	419	92	308	224	727	8:45 PM	46	145	69	245	115	3
9:00 AM	91	377	77	300	168	677	9:00 PM	27	129	64	226	91	3
9:15 AM	100	398	72	299	172	697	9:15 PM	50	129	68	202	118	3
9:30 AM	96	408	67	326	163	734	9:30 PM	22	107	44	180	66	2
9:45 AM	90	430	84	361	174	791	9:45 PM	30	108	50	168	80	2
10:00 AM	112	450	76	365	188	815	10:00 PM	27	96	40	152	67	2
10:15 AM	110	456	99	384	209	840	10:15 PM	28	87	46	138	74	2
10:30 AM	118	444	102	390	220	834	10:30 PM	23	75	32	116	55	1
10:45 AM	110	452	88	434	198	886	10:45 PM	18	60	34	109	52	1
11:00 AM	118	465	95	452	213	917	11:00 PM	18	50	26	106	44	1
11:15 AM	98	477	105	468	203	945	11:15 PM	16		24		40	
11:30 AM	126	467	146	481	272	948	11:30 PM	8		25		33	
11:45 AM	123	453	106	448	229	901	11:45 PM	8		31		39	

24 H	our	AM Pea	k Hour	PM Peal	k Hour
Direction	Volume	Time	Volume	Time	Volume
Total	12840	11:30 AM	948	4:30 PM	1049
N/B	6091	8:00 AM	478	12:45 PM	488
S/B	6749	11:30 AM	481	4:30 PM	647

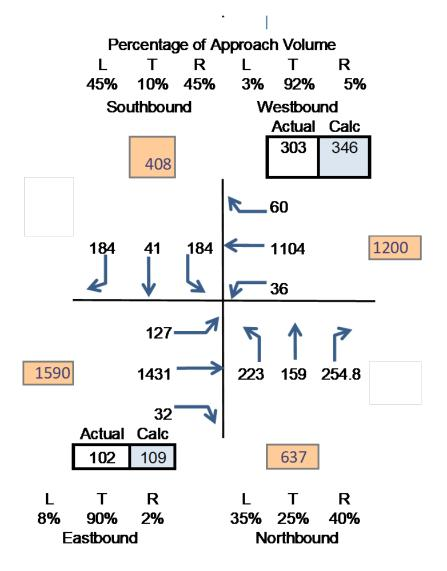
ATTACHMENT B EXCERPT FROM CALTRANS PEAK HOUR VOLUME DATA (YEAR 2021)

	Α	В	С	D	E	F	G	Н	1	J	K	L	M	N	
1	DISTRICT	ROUTE	* ROUTE_SFX	COUNTY	PM_PFX	Md	PM_SFX	LOCATION DESCRIPTION	BACK_PEAK_HOUR	BACK_PEAK_MADT	BACK_AADT	AHEAD_PEAK_HOUR	AHEAD_PEAK_MADT	AHEAD_AADT	
35	07	001		LA		13.1		LOS ANGELES, JCT. RTE. 213	3000			3700	61000		
36	07	001		LA		14.634		TORRANCE, CRENSHAW BOULEVARD	3500	58000	54000	2650	44000	40500	
37	07	001		LA		16.005		TORRANCE, JCT. RTE. 107	2350	39000		2600		39500	
38	07	001		LA		18.09		TORRANCE, PALOS VERDES BOULEVARD	1950	32000	30000	1750	29500	27500	

Source: Caltrans Traffic Census Program, Peak Hour Volume Data (Year 2021) https://dot.ca.gov/programs/traffic-operations/census



ATTACHMENT C DERIVATION OF TURNING MOVEMENTS FROM DIRECTIONAL LINK VOLUMES



PCH 2021 Peak Hour Bi-Directional Traffic Count	PCH 2021	Peak Hour	Bi-Directional	Traffic Counts
---	----------	-----------	----------------	----------------

Rte 213	East of Narbonne	3000 vph	60% EB	1800
			40% WB	1200
Crenshaw	West of Narbonne	2650 vph	60% EB	1590
			40% WB	1060

Source: Caltrans Traffic Census Program, Peak Hour Volume Data (Year 2021) https://dot.ca.gov/programs/traffic-operations/census

Narbonne Ave Peak Hour Directional Traffic Counts

	NR	28
South of PCH	637	102
North of PCH	303	408

Source: Engineering and Traffic Survey (E&TS) for Narbonne Avenue (Between Lomita Boulevard and the Rolling Hills Estates City Boundary south of Pacific Coast Highway), 2021, ADT Report (4:15 PM N/O PCH, 4:45 PM S/O PCH.

Lane Geometrics

EB L, 2TH, 1TR
WB L, 2TH, 1TR
NB L, T, R
SB L, T, R

Signalized (8-Phase)

ATTACHMENT D PM PEAK HOUR CAPACITY ANALYSIS OF PCH AND NARBONNE AVE

HCM 6th Signalized Intersection Summary
2: Pacific Coast Highway (HWY 1) & Narhone Ave.

Synchro 11 Report 06/05/2023

2: Pacific Coast Highway (HWY 1) & Narbone Ave 06/05/2023												
	٠	→	•	•	•	•	4	†	/	/	ļ	4
Movement	EBL	EBT	EBR	WBL	WBT	WBR	NBL	NBT	NBR	SBL	SBT	SBR
Lane Configurations	*	ተተኈ		ሻ	ተተኈ		7	†	7	*	^	7
Traffic Volume (veh/h)	127	1431	32	36	1104	60	223	159	255	184	41	184
Future Volume (veh/h)	127	1431	32	36	1104	60	223	159	255	184	41	184
Initial Q (Qb), veh	0	0	0	0	0	0	0	0	0	0	0	0
Ped-Bike Adj(A_pbT)	1.00		1.00	1.00		1.00	1.00		1.00	1.00		1.00
Parking Bus, Adj	1.00	1.00	1.00	1.00	1.00	1.00	1.00	1.00	1.00	1.00	1.00	1.00
Work Zone On Approach		No			No			No			No	
Adj Sat Flow, veh/h/ln	1870	1870	1870	1870	1870	1870	1870	1870	1870	1870	1870	1870
Adj Flow Rate, veh/h	138	1555	35	39	1200	65	242	173	277	200	45	200
Peak Hour Factor	0.92	0.92	0.92	0.92	0.92	0.92	0.92	0.92	0.92	0.92	0.92	0.92
Percent Heavy Veh, %	2	2	2	2	2	2	2	2	2	2	2	2
Cap, veh/h	173	2224	50	52	1808	98	286	376	319	242	330	280
Arrive On Green	0.10	0.43	0.43	0.03	0.36	0.36	0.16	0.20	0.20	0.14	0.18	0.18
Sat Flow, veh/h	1781	5138	116	1781	4958	268	1781	1870	1585	1781	1870	1585
Grp Volume(v), veh/h	138	1030	560	39	824	441	242	173	277	200	45	200
Grp Sat Flow(s),veh/h/ln	1781	1702	1850	1781	1702	1822	1781	1870	1585	1781	1870	1585
Q Serve(g_s), s	6.0	19.6	19.6	1.7	16.1	16.1	10.5	6.5	13.5	8.7	1.6	9.5
Cycle Q Clear(g_c), s	6.0	19.6	19.6	1.7	16.1	16.1	10.5	6.5	13.5	8.7	1.6	9.5
Prop In Lane	1.00		0.06	1.00		0.15	1.00		1.00	1.00		1.00
Lane Grp Cap(c), veh/h	173	1473	801	52	1241	664	286	376	319	242	330	280
V/C Ratio(X)	0.80	0.70	0.70	0.75	0.66	0.66	0.85	0.46	0.87	0.83	0.14	0.72
Avail Cap(c_a), veh/h	246	1473	801	134	1241	664	403	423	359	358	376	319
HCM Platoon Ratio	1.00	1.00	1.00	1.00	1.00	1.00	1.00	1.00	1.00	1.00	1.00	1.00
Upstream Filter(I)	1.00	1.00	1.00	1.00	1.00	1.00	1.00	1.00	1.00	1.00	1.00	1.00
Uniform Delay (d), s/veh	35.1	18.3	18.3	38.3	21.2	21.2	32.4	28.0	30.8	33.4	27.6	30.9
Incr Delay (d2), s/veh	11.3	2.8	5.0	19.6	2.8	5.2	11.1	0.9	18.4	9.7	0.2	6.4
Initial Q Delay(d3),s/veh	0.0	0.0	0.0	0.0	0.0	0.0	0.0	0.0	0.0	0.0	0.0	0.0
%ile BackOfQ(50%),veh/ln	3.1	7.7	8.9	1.0	6.5	7.5	5.3	2.9	6.6	4.3	0.7	4.0
Unsig. Movement Delay, s/veh												
LnGrp Delay(d),s/veh	46.4	21.1	23.4	57.9	24.0	26.4	43.6	28.8	49.2	43.1	27.8	37.3
LnGrp LOS	D	С	С	E	С	С	D	С	D	D	С	D
Approach Vol, veh/h		1728			1304			692			445	
Approach Delay, s/veh		23.9			25.8			42.1			38.9	
Approach LOS		С			С			D			D	
Timer - Assigned Phs	1	2	3	4	5	6	7	8				
Phs Duration (G+Y+Rc), s	6.3	38.4	16.8	18.0	11.7	33.0	14.8	20.0				
Change Period (Y+Rc), s	4.0	4.0	4.0	4.0	4.0	4.0	4.0	4.0				
Max Green Setting (Gmax), s	6.0	34.0	18.0	16.0	11.0	29.0	16.0	18.0				
Max Q Clear Time (g_c+l1), s	3.7	21.6	12.5	11.5	8.0	18.1	10.7	15.5				
Green Ext Time (p_c), s	0.0	8.2	0.3	0.4	0.1	6.1	0.2	0.5				
Intersection Summary												

intorocotion outlinary	
HCM 6th Ctrl Delay	29.1
HCM 6th LOS	С